


# Integrating Volcanic Sources into the Tsunami Warning System for the Caribbean and Adjacent Regions





Christa von Hillebrandt-Andrade, Valerie Clouard, Jelis J. Sostre-Cortés, Elizabeth Vanacore, Bernardo Aliaga, Mike Angove, Nicolas Arcos, Silvia Chacón-Barrantes, Francisco Dourado, Octavio Gomez-Ramos, Erouscilla Joseph, Laura Kong, Lloyd Lynch, Charles McCreery, Dan McNamara, Raphael Paris, Lizzette Rodriguez, Roy Watlington

#### Introduction

In the Caribbean, 14% of all probable and definite historical

tsunamis are associated with volcanoes. However, the tsunami warning system that has been widely implemented was designed for tsunamis triggered by earthquakes. For this instance, when a magnitude above a threshold is recorded and from a certain location, action from the Tsunami Service Providers (TSP) is triggered. Earthquake generated tsunamis are different from volcanic tsunamis in terms of source, detection, warning messages and modelling. As such, with the current system it is very challenging to detect the triggering of tsunamis generated by volcanoes and to compute a tsunami propagation model in real time. Furthermore, recent volcano generated tsunamis, such as Hunga Tonga (2022) and Krakatau (2018), as well as volcanic activity in Kick'em Jenny (2015), Soufreire (2020-2021) and La Palma (2021) have highlighted the need to revise and modify the established warning systems, as well as improve monitoring systems to account for volcanic sources of tsunamis. Given the close proximity between the Caribbean countries and the threat volcanoes pose to them, this reinforces the need for the implementation of a coordinated response system within the region.

## **Volcanic Sources of Tsunamis**

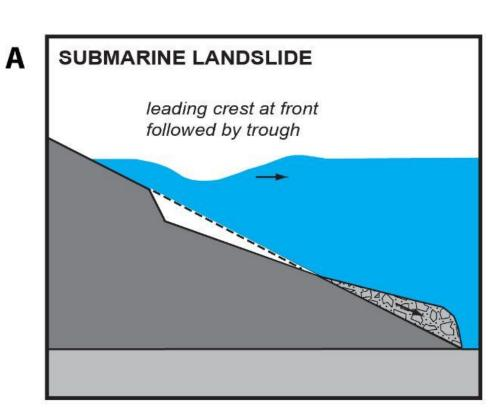
SUBAERIAL LANDSLIDE

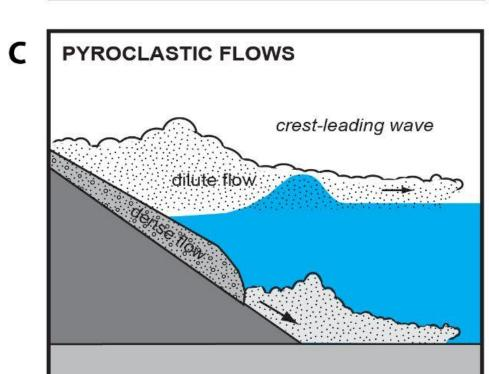
D CALDERA COLLAPSE

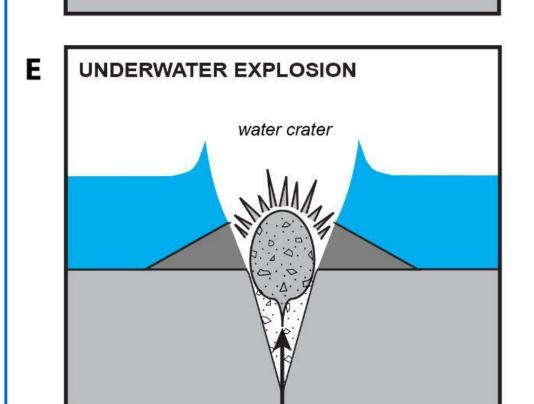
water surface subsidence

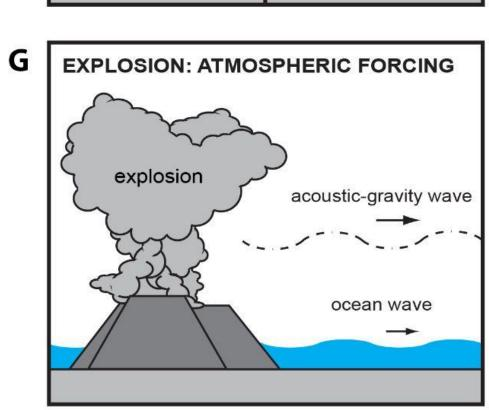
COLLAPSE OF ERUPTIVE COLUMN

crest-leading wave

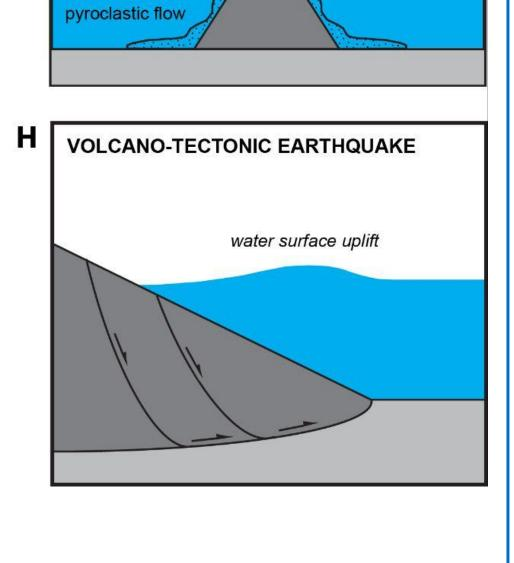






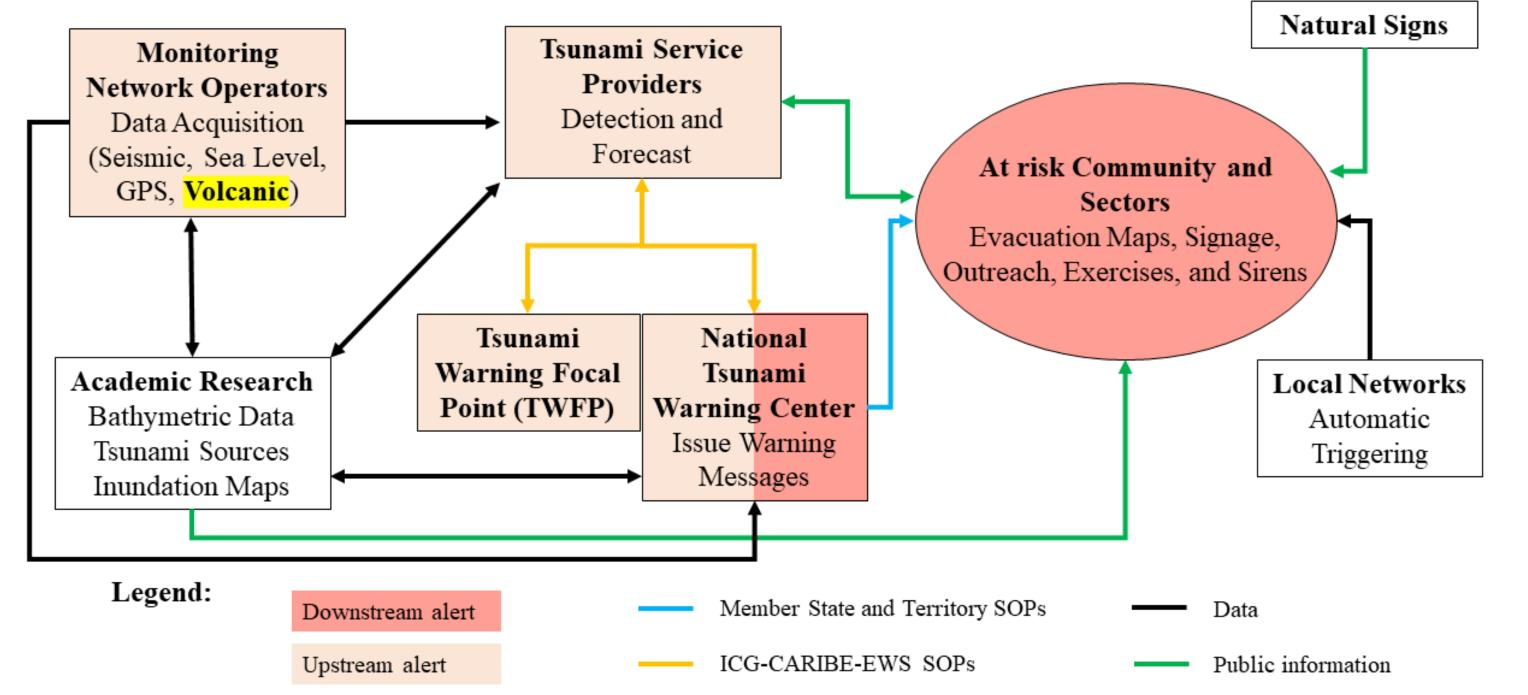


Paris et al., 2014



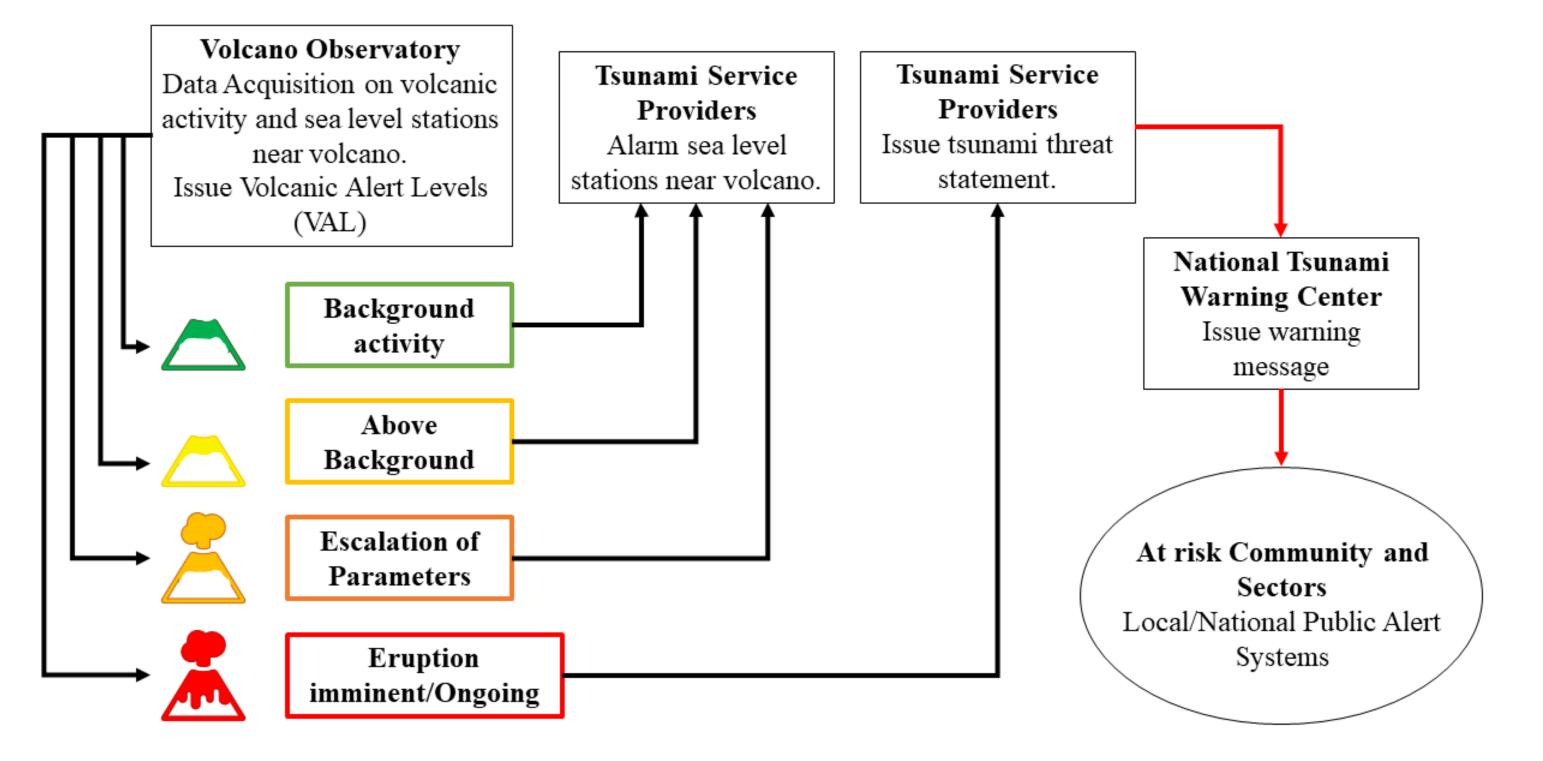
### **UNESCO/IOC CARIBE-EWS**

#### Tsunami Warning System for the Caribbean and Adjacent Regions



Above is a schematic representation of the Intergovernmental Coordination Group for the Tsunami and other Coastal Hazards Warning System for the Caribbean and Adjacent Regions (ICG/CARIBE-EWS) Early Warning System and Tsunami Service Model, including volcanic sources as part of the data acquisition to be reported to TSP.

#### Alerting on Tsunamis Generated by Volcanoes



The Intergovernmental Coordination Group for the Tsunami and other Coastal Hazards Warning System for the Caribbean and Adjacent Regions (ICG/CARIBE-EWS) Task Team on Volcanic Sources proposed schematic for alerting on tsunamis generated by volcanoes based on the established VAL in addition to data from sea level stations.

#### **Proposed Actions**

- Volcano Observatories issue warning messages of potential or ongoing eruptions to Tsunami Service Providers.
- Tsunami Service Providers then monitor tide gauge data and issue tsunami threat message to National Tsunami Warning Center if a pre-defined threshold is reached.
- Work to increase the sea level station network, specially near active volcanoes.
- Include volcanic sources in CARIBE WAVE exercises.
- Aspire for communities prone to tsunami risk to become Tsunami Ready for an effective tsunami response.

#### **Future Work**

The procedures mentioned here are essential for the development of updated tsunami warning systems that account for volcanic sources. More work and research is still yet to be done to implement the necessary revisions for these imperative systems. Such as advancing volcano scenario modeling and tsunami forecasting, as well as expanding observations, including seismic and geodetic.

#### Sample Threat Message

WECA41 PHEB 231407TSUCAX

- TSUNAMI MESSAGE NUMBER 1
- NWS PACIFIC TSUNAMI WARNING CENTER HONOLULU HI1407 UTC THU MAR 23 2023 ...TSUNAMI THREAT MESSAGE.
- \*\*\*\* NOTICE \*\*\*\* NOTICE \*\*\*\* NOTICE \*\*\*\* NOTICE \*\*\*\*
- \*\*\*\* NOTICE \*\*\*\* NOTICE \*\*\*\* NOTICE \*\*\*\* NOTICE \*\*\*\* .. TSUNAMI SOURCE EVENT PARAMETERS .
- \* ORIGIN TIME 1352 UTC MAR 23 2023 \* COORDINATES 14.8 NORTH 61.2 WEST
- \* LOCATION MOUNT PELEE VOLCANO... MARTINIQUE
- ... EVALUATION ..
- THIS INFORMATION... WIDESPREAD HAZARDOUS TSUNAMI WAVES ARE POSSIBLE. \* IT IS NOT POSSIBLE TO FORECAST TSUNAMI IMPACTS FROM THIS EVENT BUT THIS CENTER WILL CONTINUE TO MONITOR AND REPORT TSUNAMI OBSERVATIONS UNTIL IT APPEARS THE THREAT HAS PASSED
- ... TSUNAMI THREAT FORECAST

HOURS ALONG SOME COASTS OF DOMINICA... MARTINIQUE... SAINT LUCIA.. ANGUILLA... TRINIDAD TOBAGO... BONAIRE... BR VIRGIN IS... PUERTO RICO... SAINT MARTIN... SAINT BARTHELEMY... DOMINICAN REP... VENEZUELA... ARUBA... CURACAO.. HAITI... TURKS N CAICOS... BAHAMAS... CUBA... COLOMBIA... BERMUDA... PANAMA... CAYMAN ISLANDS AND JAMAICA

.. RECOMMENDED ACTIONS .

ACTION TO INFORM AND INSTRUCT ANY COASTAL POPULATIONS AT RISK IN ACCORDANCE WITH THEIR OWN EVALUATION... PROCEDURES AND THE LEVEL OF THREAT. \* PERSONS LOCATED IN THREATENED COASTAL AREAS SHOULD STAY ALERT FOR INFORMATION AND FOLLOW INSTRUCTIONS FROM NATIONAL AND LOCAL AUTHORITIES .. ESTIMATED TIMES OF ARRIVAL .

MAY DIFFER AND THE INITIAL WAVE MAY NOT BE THE  $\,$  LARGEST. A TSUNAMI IS A SERIES OF WAVES AND THE TIME BETWEEN WAVES CAN BE FIVE MINUTES TO ONE HOUR.

COORDINATES

ETA(UTC)

|                   |                 | · <b>-</b>  |            |
|-------------------|-----------------|-------------|------------|
| ROSEAU            | DOMINICA        | 15.3N 61.4W | 1401 03/23 |
| FORT DE FRANCE    | MARTINIQUE      | 14.6N 61.1W | 1403 03/23 |
| CASTRIES          | SAINT LUCIA     | 14.0N 61.0W | 1403 03/23 |
| BASSE TERRE       | GUADELOUPE      | 16.0N 61.7W | 1411 03/23 |
| KINGSTOWN         | SAINT VINCENT   | 13.1N 61.2W | 1417 03/23 |
| PLYMOUTH          | MONTSERRAT      | 16.7N 62.2W | 1423 03/23 |
| BRIDGETOWN        | BARBADOS        | 13.1N 59.6W | 1432 03/23 |
| BASSETERRE        | SAINT KITTS     | 17.3N 62.7W | 1435 03/23 |
| SINT EUSTATIUS    | SINT EUSTATIUS  | 17.5N 63.0W | 1444 03/23 |
| SAINT GEORGES     | GRENADA         | 12.0N 61.8W | 1444 03/23 |
| SABA              | SABA            | 17.6N 63.2W | 1446 03/23 |
| CHRISTIANSTED     | US VIRGIN IS    | 17.7N 64.7W | 1446 03/23 |
| SAINT JOHNS       | ANTIGUA         | 17.1N 61.9W | 1500 03/23 |
| PALMETTO POINT    | BARBUDA         | 17.6N 61.9W | 1502 03/23 |
| SIMPSON BAAI      | SINT MAARTEN    | 18.0N 63.1W | 1503 03/23 |
| THE VALLEY        | ANGUILLA        | 18.3N 63.1W | 1511 03/23 |
| PIRATES BAY       | TRINIDAD TOBAGO | 11.3N 60.6W | 1512 03/23 |
| ONIMA             | BONAIRE         | 12.3N 68.3W | 1512 03/23 |
| ANEGADA           | BR VIRGIN IS    | 18.8N 64.3W | 1515 03/23 |
| SAN JUAN          | PUERTO RICO     | 18.5N 66.1W | 1516 03/23 |
| POTENTIAL IMPACTS |                 |             |            |

MAXIMUM TSUNAMI WAVES. \* PERSONS CAUGHT IN THE WATER OF A TSUNAMI MAY DROWN... BE CRUSHED BY DEBRIS IN THE WATER... OR BE SWEPT OUT TO SEA .. TSUNAMI OBSERVATIONS .

SEA LEVEL GAUGES AT THE INDICATED LOCATIONS. THE MAXIMUM TSUNAMI HEIGHT IS MEASURED WITH RESPECT TO THE NORMAL TIDE LEVEL

GAUGE LOCATION LAT LON (UTC) HEIGHT

LE PRECHEUR MARTINI 14.8N 61.2W 1357 7.81M/25.6FT 16

.. NEXT UPDATE AND ADDITIONAL INFORMATION

\* THE NEXT MESSAGE WILL BE ISSUED IN ONE HOUR... OR SOONER IF THE SITUATION WARRANTS. \* FURTHER INFORMATION ABOUT THIS EVENT MAY BE FOUND AT WWW.TSUNAMI.GOV.

#### **VONUT Sample Threat Message 1**

..VONUT NUMBER 1.

THIS MESSAGE IS FOR THE CARIBEWAVE23 EXERCISE ONLY.

- .VOLCANO OBSERVATORY NOTICE FOR TSUNAMI THREAT ..
- ..VONUT..
- 20230323/1330Z (2) Issued:
- (3) Volcano: Pelée 360120
- (4) Current Aviation Colour Code: Red
- (5) Previous Aviation Colour Code: Orange
- (6) Source: Volcanological and Seismological Observatory of Martinique (OVSM)
- (7) Notice Number: 2023-<mark>01</mark>
- (8) Volcano Location: 1448N6110W
- (9) Area: Martinique Island, WI
- (10) Summit Elevation: 4501 FT (1372 M)
- (11) Volcanic Activity Summary: Increase in seismic activity, including tremors and
- several M>4 earthquakes at shallow depth, fissure openings, increase in fumarolic activity, important deformation of ca. 5 cm since the last 4 weeks on the southwestern flank
- (12) Sea sector of the impact (North, South, East, West) Most probably the south-western flank of Mount Pelee
- (13) Name of the sea (Caribbean, Atlantic, Dominique Channel) Most probably the
- Caribbean Sea
- (14) Closest tide gauges
- prec: https://www.ioc-sealevelmonitoring.org/station.php?code=prec
- ftfr: https://www.ioc-sealevelmonitoring.org/station.php?code=ftfr
- lero: https://www.ioc-sealevelmonitoring.org/station.php?code=lero
- rose: https://www.ioc-sealevelmonitoring.org/station.php?code=rose
- stlu: https://www.ioc-sealevelmonitoring.org/station.php?code=stlu ptmd: https://www.ioc-sealevelmonitoring.org/station.php?code=ptmd
- mrlg: https://www.ioc-sealevelmonitoring.org/station.php?code=mrlg
- (15) Remarks: The possibility of an eruption and a collapse from the south-western flank is high within the next hours or days.
- (16) Contacts: Ms: Jordane CORBEAU tel: +596 696 60 34 85 fax: +596 596 55 80 80
- Email: directionovsm@services.cnrs.fr (17) Next Notice: A new VONUT will be issued if conditions change significantly.
- Volcanic information can be found in:http://www.ipgp.fr/en

#### **VONUT Sample Threat Message 2**

- ..VONUT NUMBER 2.
- ..THIS MESSAGE IS FOR THE CARIBEWAVE23 EXERCISE ONLY...
- ..VOLCANO OBSERVATORY NOTICE FOR TSUNAMI THREAT ..
- (1) ... VOLCANO OBSERVATORY NOTICE FOR TSUNAMI THREAT VONUT
- (2) Issued: 20230323/1355Z
- (3) Volcano: Pelée 360120
- (4) Current Aviation Colour Code: Red
- (5) Previous Aviation Colour Code: Red
- (6) Source: Volcanological and Seismological Observatory of Martinique (OVSM)
- (7) Notice Number: 2023-<mark>02</mark>
- (8) Volcano Location: 1448N6110W (9) Area: Martinique Island, WI
- (10) Summit Elevation: 4501 FT (1372 M)
- (11) Volcanic Activity Summary: A new eruption began at 1350Z. Huge dome collapse confirmed by visual information at SW Pelee volcano at 1350Z and reached the sea at
- (12) Sea sector of the impact (North, South, East, West) South-west of the volcano
- (13) Name of the sea (Caribbean, Atlantic, Dominique Channel) Caribbean Sea
- (14) Closest tide gauges
- prec: https://www.ioc-sealevelmonitoring.org/station.php?code=prec
- ftfr: https://www.ioc-sealevelmonitoring.org/station.php?code=ftfr
- lero: https://www.ioc-sealevelmonitoring.org/station.php?code=lero
- rose: https://www.ioc-sealevelmonitoring.org/station.php?code=rose stlu: https://www.ioc-sealevelmonitoring.org/station.php?code=stlu
- ptmd: https://www.ioc-sealevelmonitoring.org/station.php?code=ptmd
- mrlg: https://www.ioc-sealevelmonitoring.org/station.php?code=mrlg (15) Remarks: Part of our network is unavailable. Prêcheur tide gauge might be damaged.
- (16) Contacts: Ms: Jordane CORBEAU tel: +596 696 60 34 85 fax: +596 596 55 Email: directionovsm@services.cnrs.fr
- (17) Next Notice: A new VONUT will be issued if conditions change significantly. Volcanic information can be found in:http://www.ipgp.fr/en

#### Acknowledgements

We would like to recognize the support of the ICG CARIBE EWS Task Team on Volcanic Sources, as well as the ad hoc working group of Tonga Sea Level Disturbances in the Caribbean and Adjacent regions.